

Riverina Resource Materially Increased by 36% to 278,000oz

Substantially Higher Overall Confidence

HIGHLIGHTS:

Total Mineral Resource (Measured, Indicated and Inferred) for the Riverina Deposit upgraded and increased to:

3.8Mt @ 2.3g/t Au for 278,000 Au ounces

- 36% increase in total contained ounces from the previously reported Riverina Resource (previously 205,000 ounces - 2007)
- 245% increase in the Measured and Indicated category ounces from the previously reported Riverina Resource.
- 64% of the resource ounces report to the Measured and Indicated category
- New open pit resource estimate constrained within optimised pit shell, to a depth of 150 metres, based on a gold price of A\$2,400¹ per ounce
- Resource area covers a strike extent of 1.3km, a depth of 310m and remains open in these directions
- Strong potential for this resource to grow with ongoing exploration
- > Feasibility Study work progressing, targeting completion early 2HCY20

Ora Banda Mining Limited (ASX: OBM) ("Ora Banda", "Company") is pleased to announce an updated Mineral Resource for the Riverina Project, a key part of the Davyhurst Gold Project ("Project"). Riverina is located 48km from the Davyhurst processing plant.

The total Mineral Resource at the Riverina Project has increased to **3.8Mt @ 2.3 g/t for 278k ounces** of contained gold including an open pit Mineral Resource of **3.1Mt @ 1.8 g/t Au for 183 ounces of** contained gold. The Company's Mineral Resource statement now stands at **22.2Mt @ 2.6g/t for 1,850k ounces of contained gold.** Full details of the new Resource Estimate are provided in Tables 1, 2 and Appendix 1 included within.

The updated Mineral Resource follows the successful completion of an initial 6,267m resource definition drilling program. Importantly, as a result of the focussed infill drilling program, the higher confidence Measured and Indicated component has increased by 106,000 ounces (246%) to 179,000 ounces. The Riverina Mineral Resource is reported within a A\$2,400 optimised pit shell, whereas previous Mineral Resource (2007) was reported unconstrained.

Metallurgical and geotechnical studies have commenced which aim to build on the current knowledge base. A feasibility study aimed at defining the economically viable mining envelope for the proposed open pit has also commenced. Environmental studies required for the approval process are also advancing.

The mineralisation is constrained within an optimised pit shell using a gold price of \$2,400 which demonstrates that there is a reasonable expectation that it will become economic. The Company's choice of AUD\$2,400 reflects the 10 - 15 year outlook appropriate to a Mineral Resource estimate as per JORC Clause 20.



Managing Director Comment

Ora Banda Managing Director, David Quinlivan, said: "We are pleased to deliver the Riverina Mineral Resource upgrade, which is an essential step in the development of this deposit. This very robust resource is an excellent platform with which to underpin the Ore Reserve and future development plans of proposed open pit mining. Riverina will be key for the start-up phase of the larger Davyhurst Gold Project."

TABLE 1 – RIVERINA MINERAL RESOURCE STATEMENT

| PROJECT | MEASURED | | INDICATED | | INFERRED | | TOTAL MATERIAL | | |
|------------------------|----------|----------|-----------|----------|----------|----------|----------------|----------|-----------|
| TROJECT | ('000t) | (g/t Au) | ('000t) | (g/t Au) | ('000t) | (g/t Au) | ('000t) | (g/t Au) | ('000oz.) |
| Riverina - Open Pit | 136 | 1.7 | 2,773 | 1.8 | 184 | 3.2 | 3,092 | 1.8 | 183 |
| Riverina - Underground | - | - | 132 | 3.5 | 563 | 4.4 | 694 | 4.3 | 95 |
| COMBINED TOTAL | 136 | 1.7 | 2,905 | 1.8 | 747 | 4.1 | 3,786 | 2.3 | 278 |

1. The Riverina Mineral Resource Estimate is reported within a A\$2,400/oz pit shell above 0.5 g/t Au. Underground above 2.0 g/t Au below the A\$2,400/oz pit shell.

TABLE 2 – OBM MINERAL RESOURCE STATEMENT

| PROJECT | MEA | SURED | INDICATED | | INFERRED | | TOTAL MATERIAL | | |
|-----------------|---------|----------|-----------|----------|----------|----------|----------------|----------|-----------|
| PROJECT | ('000t) | (g/t Au) | ('000t) | (g/t Au) | ('000t) | (g/t Au) | ('000t) | (g/t Au) | ('000oz.) |
| Davyhurst Total | 300 | 2.8 | 14,400 | 2.4 | 7,300 | 2.4 | 21,900 | 2.4 | 1,710 |
| Mount Ida Total | - | - | 140 | 18.6 | 180 | 10 | 320 | 13.8 | 140 |
| Combined Total | 300 | 2.8 | 14,500 | 2.6 | 7,500 | 2.6 | 22,200 | 2.6 | 1,850 |

1. Values in the above table have been rounded.

2. Refer to Appendix 1 for a full Resource table

Investor & Media Queries:

David Quinlivan Managing Director +61 418 948 944



Pursuant to ASX listing rule 5.8, and in addition to the information contained in Appendix 3, the Company provides the following in respect of the 2019 Riverina Resource update:

OVERVIEW OF THE RIVERINA DEPOSIT

The main Riverina deposit is one of five key priority mining targets at the Davyhurst Project. It is at an advanced stage with a high proportion of oxide tonnes defined. The latest resource definition drilling focused on the larger tonnage potential of the footwall lode system located east of the Main Lode (Figure 2), namely the Murchison and Reggie Lodes (Figure 1).

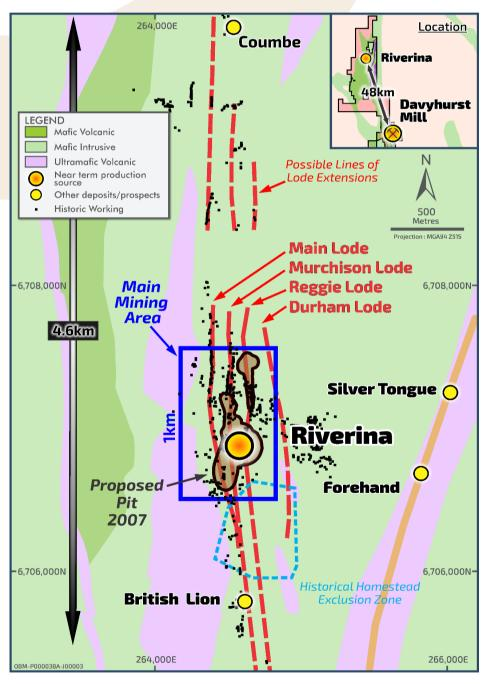


Figure 1 – Riverina overview plan showing mineralised lodes within the Main Mining Area and historic workings.



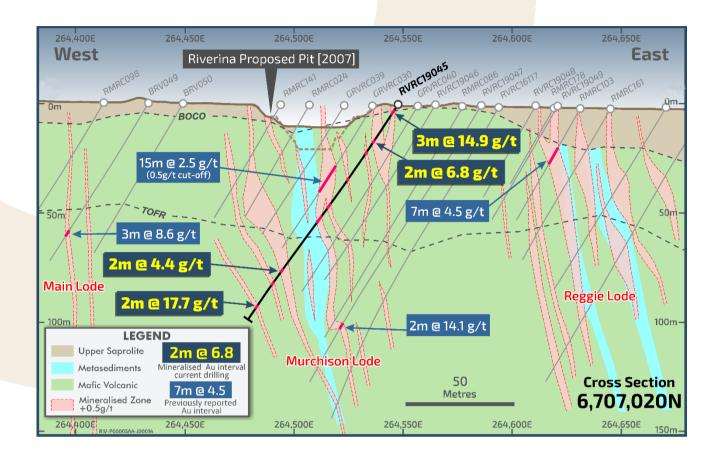


Figure 2 – Cross Section 6,7070,020N highlighting results from recent drilling

Refer ASX announcement dated 17 April 2018, 29 July 2019, 26 August 2019, 16 September 2019 and for further drilling details refer to the Company's website; Project Overview <u>www.orabandamining.com.au</u>

COMPARISON TO PREVIOUS MINERAL RESOURCE

The new Mineral Resource for Riverina is reported within a constraining optimised pit shell, generated using an input gold price of A\$2,400/oz and including Measured, Indicated and Inferred categories. The previous Mineral Resource Estimate (MRE) was undertaken in 2007 by Monarch Gold. This resource is quite dissimilar for a number of reasons:

- Considerable additional drilling (including close-spaced RC grade control) since the 2007 MRE.
- 2007 MRE was a diluted resource with dilution incorporated into the mineralisation wireframes. Initial wireframes were defined using a 1 g/t Au cut-off, before adding dilution.
- The entire 2007 resource was reported unconstrained to a 1 g/t Au cut-off without consideration of mining envelopes and depths of potential extraction.

GEOLOGY AND GEOLOGICAL INTERPRETATION

Mafic and ultramafic extrusive volcanics and volcanogenic sedimentary lithologies (wacke, siltstone, shales) are found in the Riverina resource area. They have been altered to amphibolite grade metamorphism and the sediments comprise schist and mylonite. The mine sequence dips sub-vertically to the east and lies within the limb of an overturned fold with vergence relationships indicating a synformal closure to the east.



The metabasalt comprises mineral assemblages of hornblende-biotite-feldspar and bleached patches, possibly sericite, that may have been feldspar phenocrysts. Subsequent retrograde alteration of the metabasalt has produced mineral assemblages of actinolite-chlorite ⁺/- biotite ⁺/- sericite. Mylonite zones occur near the contact with sediments and ultramafic.

Ultramafic units to the west of the deposit are altered komatilites; they are highly deformed and comprise mineral assemblages of chlorite-actinolite-talc-carbonate and chlorite-anthophyllite-carbonate ⁺/- tremolite.

The sediments are extremely altered and occur as felsic schists and mylonite. The Riverina meta-sediments are frequently fresh host rocks for mineralisation for the footwall lodes within boudinaged and folded quartz veins parallel with schistose fabrics, emplaced during ductile deformation.

Post-mineralisation pegmatite dykes form an ESE-trending dyke swarm that cross-cut all lithologies. Brittle faults sometimes occur along the dykes and sinistral strike slip offsets along these faults were recorded in the underground mine. Dykes can be up to 10 metres wide but are commonly <1m.

Structure

Subvertical faults subparallel to the Main Riverina Lode have been mapped from underground, they intersect the lodes at low angles (<10°), they are highly foliated and 2-3 metres wide with fault gouge in localised areas.

Cross faults strike NW-SE and dip 28° to 48° NE. From underground mapping on the 3-Level, they exhibit a sinistral sense of movement, have a displacement of 5 to 8m and likely extend into the Murchison and Reggie Lodes. The fault structures tend to be 0.5 to 1.0 metres in true width with internal brecciation bleaching and quartz veining.

Low angle faults and joints strike NNE-SSW and dip 10° to 40° to the WNW throughout the underground mine. They often appear as single planes and occasionally as sets of close-spaced fractures. Individually they appear to have no significant effect on mineralisation and grade; however, when they occur as a set, they offset the lode. The maximum observed offset was 1.5 metres horizontally. These faults appear to have a dextral movement.

Alteration & Mineralisation

The Riverina Deposit is classified as a structurally controlled lode deposit, with the highest-grade and most persistent "shoots" of gold mineralisation associated with quartz veining, veinlet arrays and associated silicification. In mineralised zones, quartz veins are surrounded by visible wall-rock alteration haloes typically <5 metres wide, which are relatively small. Depending on vein density and silicification intensity, the alteration haloes may overlap or, where the veins are more widely spaced, the haloes may be separated by unaltered country rock. The common mineralisation assemblage is silica-sericite-pyrite-arsenopyrite (with pale green sericite).

Dominant sulphide minerals include pyrrhotite and pyrite, with pyrrhotite often replacing pyrite. Arsenopyrite has been observed in localised areas in the highest gold grade intervals. It is also present in areas where a strong penetrative deformation fabric occurs, like ultramafic schist where no gold mineralisation is present. Euhedral sulphides commonly occur on the rims of quartz veins. Sulphide abundance is relatively low and ranges from trace to 1% but mostly 0.5%. Massive diagenetic pyrite (with occasional replacement of pyrite by pyrrhotite), occur in graphitic pyritic shale units that are between 0.2 to 4 metres thick. Shales with massive pyrite layers are commonly altered and mineralised.



Weathering

A deep weathering profile exists at Riverina. Weathering increases significantly within shear zones and reaches depths of 80m in the centre of the deposit and 40 to 50m on the flanks of the main shear structures. Areas of laterite development have been identified from close spaced RC grade control drilling. These areas extend from surface down to 5 to 7 metres and are laterally quite extensive.

DRILLING AND SAMPLING, AND SAMPLE ANALYSIS TECHNIQUES

Resource definition drilling at Riverina has been ongoing since 1984 and completed by numerous operators. Table 1 shows the drilling by operator. All RC and diamond drilling at the deposit is deemed suitable for resource estimation purposes. In most cases drilling by early operators (pre 2000) is well documented and to industry standards of the time.

| COMPANY | DEDIOD | | RC | | DD | R | CDD | AIRC | ORE | R | AB |
|---------------------|--------------|--------|--------|--------|----------|--------|--------|--------|--------|--------|--------|
| COMPANY | PERIOD | NUMBER | METRES | NUMBER | METRES | NUMBER | METRES | NUMBER | METRES | NUMBER | METRES |
| RIVERINA GOLD | 1984 to 1993 | 109 | 6,237 | 28 | 5,510.8 | 12 | 3,011 | | | | |
| RIVERINA GOLD MINES | 1993 to 1994 | 123 | 7,869 | | | | | | | 45 | 1,772 |
| GREATER PACIFIC | 1997 | 1 | 153 | | | 6 | 1,848 | | | | |
| BARMINCO | 2000 | 9 | 1,775 | | | | | | | | |
| BARRA | 2001 to 2003 | 57 | 7,424 | | | 4 | 1,366 | | | 33 | 1,494 |
| RIVERINA RES | 2006 to 2007 | 136 | 8,483 | | | | | 3 | 96 | 18 | 663 |
| MONARCH | 2007 to 2008 | 231 | 15,941 | | | | | | | 7 | 344 |
| EGS/OBM | 2016 to 2018 | 51 | 4,456 | 60 | 9,607.5 | 1 | 275 | | | | |
| | | 717 | 52,338 | 88 | 15,118.3 | 23 | 6,500 | 3 | 96 | 103 | 4,273 |

Table 2 Historical Riverina Drilling by Operator

Upper portions of the deposit are generally drilled to a nominal 20mE x 20mN grid and occasionally wider on a 20mE x 40mN grid. Numerous RC grade control holes drilled by Monarch Gold on a 5m x 5m grid are not included in the table above. The majority of holes are inclined at 60° to the west, some at -60° to the east and very few were vertical. Ore zones are approximately N-S striking and sub-vertical to steep east dipping. The majority of holes (drilled to the west) are therefore near-optimally oriented to minimise any sample bias due to drill orientation.

Early holes were not surveyed down hole but collars were surveyed in the Riverina Mine local grid. Later drilling was surveyed down hole by Electronic Multishot (Monarch), gyro and single shot (Riverina Resources) and reflex digital downhole camera (EGS/OBM). Collars were surveyed by DGPS (Riverina Resources) and RTKGPS (Monarch, EGS/OBM). Collars drilled by Barra Resources were picked up by the nearby First Hit Mine Surveyor. Barra Resources holes were downhole surveyed by the drilling company.

No sample recovery information is available for historical drilling. Monarch Gold state that "good recoveries from RMRC series RC drilling were observed". OBM RC drill sample recovery is monitored and visually checked for recovery, moisture and contamination. RC sample weights were recorded at the laboratory and monitored. The DD drill core was measured and orientated to determine recovery. Core recovery was generally good.



Sample Analysis Method

For historic operators, RC samples were generally collected from a cyclone and further split to produce a sample of around 3 kg weight. Core was sampled to geological intervals by an unknown sample method. Samples were sent to accredited laboratories for gold analysis. Early samples from drilling by Riverina Gold and Riverina Gold Mines was assayed by Aqua Regia method using a 25 g charge. All subsequent drill samples were by Fire Assay using a 40g or 50g charge. RC samples from OBM drilling were submitted as individual 1 m samples taken onsite from the rig cone splitter. Half NQ core samples were cut by core saw and sample intervals were selected by the geologist and defined by geological boundaries. All samples were dried, crushed (where necessary), split, pulverised and a 50g charge taken for analysis.

ESTIMATION METHODOLOGY

Ordinary Kriging (OK) was used for the Riverina Mineral Resource Estimation. Ore zones were defined on section by digitising strings to enclose areas of gold mineralisation and guided by presence and abundance of alteration, sulphides and veining and structural data. A cut-off grade of 0.5 g/t was used to separate ore and waste and a minimum downhole width of 2 m was employed. Wireframes were created from the string interpretations. Three shear systems are evident and appear to converge in the south. From west to east are the historically mined Main lodes, Central lodes and East lodes.

Raw assays were analysed and a 1 metre downhole composite length was chosen based on the abundance of 1 metre RC samples and the sometimes narrow nature of the modelled ore zones. Raw assay samples were composited in Micromine prior to estimation. Samples were assigned to the mineralisation wireframe they fall within. Downhole compositing was completed for each hole, the compositing starting from the point where the hole enters the wireframe. A minimum composite length of 0.75 x Composite Length was adopted. Any composite >= 0.75 m was accepted and any residuals (<0.25 m) were discarded. Only composite samples within wireframed mineralisation domains were used in the estimation.

Top cuts were applied on the domain by domain basis. Selected domains with high variability and high maximum grades were selected for top cutting to reduce the influence of the high grade composites. In total 83 composites were top-cut out of 11,985 (0.7%).

In order to check the validity of the interpreted boundaries, contact analysis plots were completed for selected domains. Contact plots were also produced within mineralised domains to determine whether domains should be separated by weathering state for estimation purposes. Domain/waste boundaries were treated as hard boundaries and for estimation purposes the mineralised domains were not separated into oxide, transitional and fresh sub domains.

Variography, to determine the spatial continuity, was applied to gold composites using Supervisor software. A normal scores (gaussian) transform was used to model the spatial structure before back transforming into real space.

Oxidation was applied based in DTM surfaces defined from geological drill logs. 767 density measurements were taken from drill core and fresh samples were able to be validated against 321 historic density readings taken from underground in 1988 and analysed by Analabs, Kalgoorlie. Densities applied were 1.9 t/m³ (oxide), 2.5t/m³ (transitional) and 2.9 t/m³ (fresh).

The model was depleted for open pit mining by using a post-mining topography surface. Underground mining was depleted using wireframe shapes digitised from historic long-section plans showing stope and drive outlines.



CRITERIA USED FOR CLASSIFICATION

Classification attempts to categorise areas of the block model to reflect confidence in the geological framework and estimation quality. The classification takes account of confidence in the geological interpretation, sample density and assay QAQC. In order to avoid a mosaic style of classification, solid wireframes were constructed to encompass areas considered to adequately fulfil the requirement to be classified as either, measured, indicated or inferred:

- Measured Near surface areas defined by close spaced RC grade control drilling
- Indicated Areas with drill spacing up to approximately 20 mE x 20 mN and with reasonable confidence in the geological interpretation and grade continuity
- Inferred Areas with drill spacing in excess of 20 mE x 20 mN and where grade continuity is poorer as defined by a lower sample density, even though geological continuity may be apparent.

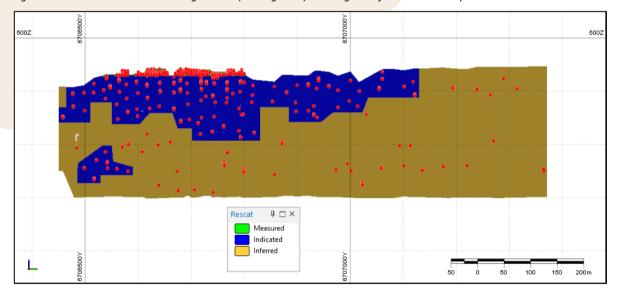


Figure 3 Riverina Main Lode East Long Section (looking west) showing classification and sample locations

Figure 4 Riverina Main Lode West Long Section (looking west) showing classification and sample locations

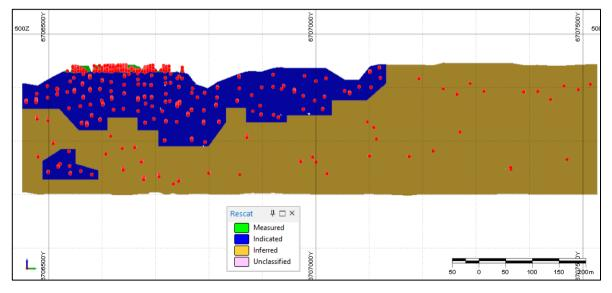
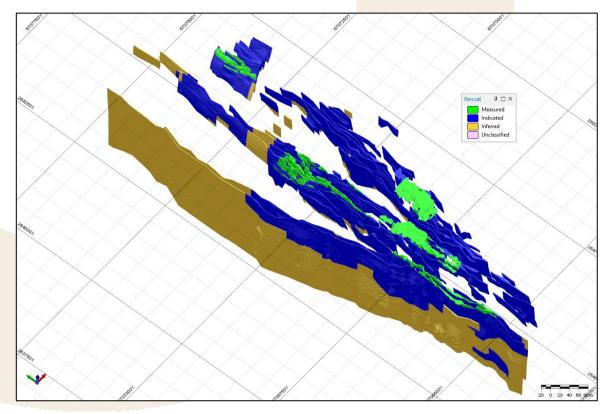


Figure 5 Isometric View (looking down towards the NE) showing classification of mineralised lodes





CUT-OFF GRADES

The portion of the Mineral Resource within the \$2400 pit shell was reported using a cut-off grade of 0.5 g/t and is based on the constraints used to wireframe the mineralisation.

The portions of the Mineral Resource that exists below the pit shell was reported using a 2 g/t cut-off grade, being an approximate estimate of the incremental cut-off for narrow vein underground open stoping.

MODIFYING FACTORS

Reasonable prospects for eventual economic extraction for the Riverina Mineral Resource update was confirmed by applying the conceptual \$2,400 pit shell which was generated using the Mineral Resource block model as described above. A possible economic mining inventory was determined from the Measured, Indicated and Inferred material within the unconstrained Mineral Resource. Pit slopes used in the conceptual optimisation were based on typical slope parameters used in the Western Australian goldfields for oxide, transition and fresh respectively. Allowance was made for in-pit ramps. Assumed mining costs were applied on a progressive bench by bench basis using contractor supplied budget quotations for the Davyhurst project received in October 2018 for the Davyhurst project area. The average mining costs for the pit shell was estimated to be \$4.2 per tonne of material mined. The conceptual combined processing and administration cost applied was \$43 per tonne processed. A dilution factor of 15% and mining recovery of 95% was applied to define the potential economic mining inventory within the pit shell.

With the exception of the underground cut-off as mentioned above, no modifying factors were applied to the underground portion of the Mineral Resource.



Competent Persons Statement

The information in this Announcement that relates to Exploration Results, and the Sand King, Missouri and Riverina Mineral Resources is based on information compiled under the supervision of Mr Andrew Czerw, an employee of Ora Banda Mining Limited, who is Member of the Australian Institute of Mining and Metallurgy. Mr Czerw has sufficient experience which is relevant to the style of mineralisation and type of deposit under consideration and to the activity which he is undertaking to qualify as a Competent Person as defined in the 2012 Edition of the 'Australasian Code for Reporting of Exploration Results, Mineral Resources and Ore Reserves'. Mr Czerw consents to the inclusion in the report of the matters based on his information in the form and context in which it appears.

The information in this Announcement that relates to Mineral Resources is based on information compiled under the supervision of Mr Andrew Czerw, an employee of Ora Banda Mining Limited, who is Member of the Australian Institute of Mining and Metallurgy. Mr Czerw has sufficient experience which is relevant to the style of mineralisation and type of deposit under consideration and to the activity which he is undertaking to qualify as a Competent Person as defined in the 2004 and 2012 Edition of the 'Australasian Code for Reporting of Exploration Results, Mineral Resources and Ore Reserves'. The Company confirms that it is not aware of any new information or data that materially affects the information on any estimates apart from Riverina, included in the original market announcements dated 15 December 2016 & 3 January 2017 and to ASX release "Prospectus" on 30 April 2019. The Company confirms that the form and context in which the Competent Person's findings are presented have not been modified from the original announcement and, in the case of estimates of Mineral Resources, all material assumptions and technical parameters underpinning the estimates in the initial announcement continue to apply and have not materially changed. This information was prepared and first disclosed under the JORC Code 2004. It has not been updated since to comply with the JORC Code 2012 on the basis that the information has not materially changed since it was last reported.

Unless otherwise stated, all Mineral Resources and Ore Reserves (with the exception of Missouri, Sand King and Riverina) are reported in accordance with JORC 2004. The relevant information has not been updated since to comply with the JORC Code 2012 on the basis that the information has not materially changed since it was last reported.

Forward-looking Statements

This Announcement contains forward-looking statements which may be identified by words such as "believes", "estimates", "expects', "intends", "may", "will", "would", "could", or "should" and other similar words that involve risks and uncertainties. These statements are based on an assessment of present economic and operating conditions, and on a number of assumptions regarding future events and actions that, as at the date of this Announcement, are expected to take place.

Such forward-looking statements are not guarantees of future performance and involve known and unknown risks, uncertainties, assumptions and other important factors, many of which are beyond the control of the Company, the Directors and management of the Company. These and other factors could cause actual results to differ materially from those expressed in any forward-looking statements.

The Company has no intention to update or revise forward-looking statements, or to publish prospective financial information in the future, regardless of whether new information, future events or any other factors affect the information contained in this Announcement, except where required by law.

The Company cannot and does not give assurances that the results, performance or achievements expressed or implied in the forwardlooking statements contained in this Announcement will actually occur and investors are cautioned not to place undue reliance on these forward-looking statements.



Appendix 1 – Mineral Resource Table

| PROJECT | MEA | SURED | INDIC | ATED | INFERRED | | TOTAL MATERIAL | | |
|----------------------------|---------|----------|---------|----------|----------|----------|----------------|----------|-----------|
| TROJECT | ('000t) | (g/t Au) | ('000t) | (g/t Au) | ('000t) | (g/t Au) | ('000t) | (g/t Au) | ('000oz.) |
| GOLDEN EAGLE | - | - | 345 | 2.5 | 311 | 2.6 | 656 | 2.5 | 54 |
| LIGHTS OF ISRAEL | - | - | 74 | 4.3 | 180 | 4.2 | 254 | 4.2 | 35 |
| MAKAI SHOOT | - | - | 1,985 | 2.0 | 153 | 1.7 | 2,138 | 2.0 | 136 |
| WAIHI | - | - | 805 | 2.4 | 109 | 2.4 | 914 | 2.4 | 71 |
| Central Davyhurst Subtotal | - | - | 3,200 | 2.2 | 800 | 2.6 | 3,962 | 2.3 | 296 |
| LADY GLADYS | - | - | 1,858 | 1.9 | 190 | 2.4 | 2,048 | 1.9 | 128 |
| RIVERINA AREA | 136 | 2 | 2,905 | 1.8 | 746 | 4.1 | 3,786 | 2.3 | 278 |
| FOREHAND | - | - | 386 | 1.7 | 436 | 1.9 | 822 | 1.8 | 48 |
| SILVER TONGUE | - | - | 155 | 2.7 | 19 | 1.3 | 174 | 2.5 | 14 |
| SUNRAYSIA | - | - | 175 | 2.1 | 318 | 2.0 | 493 | 2.0 | 32 |
| Riverina-Mulline Subtotal | 136 | 2.1 | 5,479 | 2.1 | 1,709 | 2.3 | 7,323 | 2.2 | 500 |
| SAND KING | - | - | 1,773 | 3.3 | 680 | 3.7 | 2,453 | 3.4 | 271 |
| MISSOURI | - | - | 2,022 | 3.0 | 409 | 2.6 | 2,431 | 2.9 | 227 |
| PALMERSTON / CAMPERDOWN | - | - | 118 | 2.3 | 174 | 2.4 | 292 | 2.4 | 22 |
| BEWICK MOREING | - | - | - | - | 50 | 2.3 | 50 | 2.3 | 4 |
| BLACK RABBIT | - | - | - | - | 434 | 3.5 | 434 | 3.5 | 49 |
| THIEL WELL | - | - | - | - | 18 | 6.0 | 18 | 6.0 | 3 |
| Siberia Subtotal | - | - | 3,913 | 3.1 | 1,765 | 3.2 | 5,678 | 3.1 | 576 |
| CALLION | - | - | 86 | 2.8 | 83 | 2.3 | 169 | 2.6 | 14 |
| Callion Subtotal | - | - | 86 | 2.8 | 83 | 2.3 | 169 | 2.6 | 14 |
| FEDERAL FLAG | 32 | 2.0 | 112 | 1.8 | 238 | 2.5 | 382 | 2.3 | 28 |
| SALMON GUMS | - | - | 199 | 2.8 | 108 | 2.9 | 307 | 2.8 | 28 |
| WALHALLA | - | - | 448 | 1.8 | 216 | 1.4 | 664 | 1.7 | 36 |
| WALHALLA NORTH | - | - | 94 | 2.4 | 13 | 3.0 | 107 | 2.5 | 9 |
| MT BANJO | - | - | 109 | 2.3 | 126 | 1.4 | 235 | 1.8 | 14 |
| MACEDON | - | - | - | - | 186 | 1.8 | 186 | 1.8 | 11 |
| Walhalla Subtotal | 32 | 2.0 | 962 | 2.1 | 887 | 2.0 | 1,881 | 2.1 | 126 |
| IGUANA | - | - | 690 | 2.1 | 2,032 | 2.0 | 2,722 | 2.0 | 177 |
| LIZARD | 106 | 4.0 | 75 | 3.7 | 13 | 2.8 | 194 | 3.8 | 24 |
| Lady Ida Subtotal | 106 | 4.0 | 765 | 2.3 | 2,045 | 2.0 | 2,916 | 2.1 | 201 |
| Davyhurst Total | 300 | 2.8 | 14,400 | 2.4 | 7,300 | 2.4 | 21,900 | 2.4 | 1,710 |
| BALDOCK | - | - | 136 | 18.6 | 0 | 0.0 | 136 | 18.6 | 81 |
| METEOR | - | - | - | - | 143 | 9.3 | 143 | 9.3 | 43 |
| WHINNEN | - | - | - | - | 39 | 13.3 | 39 | 13.3 | 17 |
| Mount Ida Total | - | - | 140 | 18.6 | 180 | 10.2 | 320 | 13.8 | 140 |
| Combined Total | 300 | 2.8 | 14,500 | 2.6 | 7,500 | 2.6 | 22,200 | 2.6 | 1,850 |

1. All Mineral Resources listed above, with the exception of the Missouri, Sand King and Riverina Mineral Resources, were prepared previously and first disclosed under the JORC Code 2004 (refer to ASX release "*Prospectus*", *30 April 2019*). These Mineral Resources have not been updated in accordance with JORC Code 2012 on the basis that the information has not materially changed since it was last reported.

2. The Missouri and Sand King Mineral Resources have been updated in accordance with all relevant aspects of the JORC code 2012, and initially released to the market on 15 December 2016 (Missouri) 3 January 2017 (Sand King).

3. The Riverina Mineral Resource Estimate is reported within a A\$2,400/oz pit shell above 0.5g/t. UG above 2.0g/t below \$A2,400/oz pit shell.

4. The values in the above table have been rounded.

JORC CODE, 2012 EDITION – TABLE 1 REPORT TEMPLATE

Section 1 Sampling Techniques and Data

Information for historical (Pre Ora Banda Mining Limited from 1996 and 2001) drilling and sampling has been extensively viewed and validated where possible. Information pertaining to historical QAQC procedures and data is incomplete but of a sufficient quality and detail to allow drilling and assay data to be used for resource estimations. Further, Ora Banda Mining Limited has undertaken extensive infill and confirmation drilling which confirm historical drill results. Sections 1 and 2 describe the work undertaken by Ora Banda Mining Limited and only refer to historical information where appropriate and/or available.

| Criteria | JORC Code explanation | Commentary |
|------------------------|---|---|
| Sampling techniques | Nature and quality of sampling (eg cut channels, random chips, or specific specialised industry standard measurement tools appropriate to the minerals under investigation, such as down hole gamma sondes, or handheld XRF instruments, etc). These examples should not be taken as limiting the broad meaning of sampling. Include reference to measures taken to ensure sample representivity and the appropriate calibration of any measurement tools or systems used. Aspects of the determination of mineralisation that are Material to the Public Report. In cases where 'industry standard' work has been done this would be relatively simple (eg 'reverse circulation drilling was used to obtain 1 m samples from which 3 kg was pulverised to produce a 30 g charge for fire assay'). In other cases more explanation may be required, such as where there is coarse gold that has inherent sampling problems. Unusual commodities or mineralisation types (eg submarine nodules) may warrant disclosure of detailed information. | Monarch Gold Mining Company Ltd; Industry standard work. RC samples collected and sent to certified laboratories for crushing, pulverising and assay by fire assay (RC) and aqua regia (RAB). Riverina Resources Pty Ltd; Industry standard work. RAB samples taken every metre, composited to 4m using a spear. Samples crushed, pulverised and 50g charge taken for fire assay. RC four metre composite samples were collected using a sample spear. RC and diamond samples crushed, pulverised and 50g charge taken for fire assay and/or 4 acid digest. Any gold anomalous 4m composite samples were re-sampled over 1m intervals using a riffle splitter and also sent to Kalgoorlie Assay Laboratory for gold analysis by 50g fire assay. Barra Resources Ltd; Industry standard work. The entirety of each hole was sampled. Each RC and RAB hole was sinitially sampled by 4m composites using a spear or scoop. To obtain a representative sample, the entire 1m sample was split using a riffle splitter into a calico bag. Whole diamond core samples for ore zones were sampled. Entire samples were pulverised before splitting and a 50g charge taken for fire assay. Carpentaria Exploration Company Pty Ltd; Samples were collected using a sample spear. About 2kg samples were despatched for analysis. Samples crushed, pulverised and a 50g charge taken for fire assay. Malanti Pty Ltd; Industry standard work. 1m samples were collected via a cyclone and passed through a triple splitter giving a 12.5% split of about 2kg. A trowel was used to scoop the samples for crushed, pulverised and a 50g charge taken for fire assay. Malanti Pty Ltd; Industry standard work. Composites analysis. Sample crushed, pulverised and a 50g charge taken for analysis. Samples for assay were then taken with composite intervals based on geology. Many of the single splits were selected for assay in the first instance. Samples packed in poly weave bags were freighted for analysis. Sample crushed, pulverised and a |
| Drilling techniques | Drill type (eg core, reverse circulation, open-hole hammer, rotary air blast, auger, Bangka, sonic, etc) and details (eg core diameter, triple or standard tube, depth of diamond tails, face-sampling bit or other type, whether core is oriented and if so, by what method, etc). | Monarch Gold Mining Company Ltd; Aircore and RAB holes were drilled by Challenge Drilling. All RC holes were drilled by Kennedy Drilling Contractors with 5^{1/2"} hammer. Riverina Resources Pty Ltd; RC holes drilled with 5^{1/4"} hammer. Unknown diamond core diameter. Barra Resources Ltd; Holes were drilled by Resource Drilling Pty Ltd using a Schramm 450 drill rig. Carpentaria Exploration Company Pty Ltd; RC drilling by Robinson contractors. Face sampling hammer used. Malanti Pty Ltd; Holes were drilled by Redmond Drilling of Kalgoorlie using a truck mounted Schramm rig with a compressor rated at 900 cfm 350 psi. Riverina Gold Mines NL; Vacuum holes were drilled by G & B Drilling using a Toyota Landcruiser mounted Edsom vacuum rig fitted with |

| Criteria | JORC Code explanation | Commentary |
|--------------------------------|--|--|
| | | a 2 inch (5.08cm) diameter blade. RAB holes were drilled by PJ and RM Kennedy using a Hydro RAB 50 drill rig mounted on a 4 wheel Hino truck with 600 cfm/200 PSI air capacity. A 51/4 inch hammer and blade were used. RC holes were drilled by either Civil Resources Ltd using an Ingersoll Rand T4W heavy duty percussion rig fitted with a 900 cfm at 350 PSI air compressor and a 51/4 inch (13,34cm diameter) RC hollow hammer or by Swick Drilling using an Ingersoll Rand TH 60 reverse circulation drill rig with 750 cfm/350 PSI air capacity and a 51/4 inch RC hollow hammer or by B. Stockwell of Murray Black's Spec Mining Services using a rig mounted on an 8 x 4 Mercedes. Riverina Gold NL; RC hole were drilled by Green Drilling using Schramm T66 rig. Diamond holes were drilled by Longyear. Diamond holes were sometimes drilled with a RC pre-collar, HQ core and a NQ2 core drilled. OBM - 5 inch diameter RC holes using face sampling hammer with samples collected under cone splitter. HQ3 coring to approx. 40m, then NQ2 to BOH. All core oriented by reflex instrument. |
| Drill sample recovery | Method of recording and assessing core and chip sample recoveries and results assessed. Measures taken to maximise sample recovery and ensure representative nature of the samples. Whether a relationship exists between sample recovery and grade and whether sample bias may have occurred due to preferential loss/gain of fine/coarse material. | Auger, RAB and RC drill recoveries were not recoded by Monarch Gold Mining Company Ltd, Riverina Resources Pty Ltd, Barra Resources Ltd, Carpentaria Exploration Company Pty Ltd, Malanti Pty Ltd, Riverina Gold Mines NL or Riverina Gold Mines NL. However Monarch, in a Riverina resource report state that "Good recoveries for RMRC series RC drilling were observed. Minor water was encountered in 27 of the RMRC series drill holes" Diamond Core recoveries are very high due to the competent ground. Any core recovery issues are noted on core blocks and logged. OBM - Diamond drill recoveries are recorded as a percentage calculated from measured core against downhole drilled intervals (core blocks). RC sample weights as received by the laboratory are recorded and monitored. There is no known relationship between sample recovery and grade. |
| Logging | Whether core and chip samples have been geologically and geotechnically logged to a level of detail to support appropriate Mineral Resource estimation, mining studies and metallurgical studies. Whether logging is qualitative or quantitative in nature. Core (or costean, channel, etc) photography. The total length and percentage of the relevant intersections logged. | Monarch Gold Mining Company Ltd; Qualitative: lithology, mineralisation code, alteration, vein code, sulphide code. Quantitative; percent mineralisation, alteration intensity, percent vein, percent sulphide. Riverina Resources Pty Ltd; Qualitative: lithology, minerals, oxidation, colour, grain, texture, texture intensity, alteration, sulphide, comments. Quantitative: alteration intensity, percent sulphide, percent quartz veins. Barra Resources Ltd; Each meter from all RC drill holes was washed, sieved and collected in chip trays and stored at the Barminco First Hit Mine office. These rock chips were geologically logged using the Barminco Pty Ltd geological logging codes. This data was manually recorded on logging sheets or captured digitally using a HP Jornada hand held computer utilising the Micromine Field Marshall program and entered into a digital database at the Barminco First Hit Mine office. Each diamond drill holes was recovered according to the driller's core blocks and metre marked. The core was logged to the centimetre, and samples were marked up accordingly. The core was geologically logged using the Barminco Pty Ltd geological logging codes. This data was manually recorded on logging sheets in the field and entered into a digital database at the Barminco First Hit Mine office. Qualitative: qualifier, lithology, mineralisation, alteration, grain size, texture, colour, oxidation. Quantitative; percent quartz. Logged on a merce basis. Carpentaria Exploration Company Pty Ltd; Qualitative: description. Quantitative; percent veins, percent sulphides. Qualitative for RAB holes and RC holes from RV110 to RV295: colour, grain size, alteration minerals, rock type, sluphides. Qualitative for RAB holes and RC holes from RV110 to RV295: colour, grain size, alteration minerals, rock type, sluphides. Qualitative for RC holes from RV296 to RV350; percent quartz. Riverina Gold NL; Qualitative: ROD, lithology, mineralisation, alteration, wethering, vei |
| Sub- sampling techniques | If core, whether cut or sawn and whether quarter, half or all core taken. If non-core, whether riffled, tube sampled, rotary | Monarch Gold Mining Company Ltd; Drill hole samples were collected at 4m and 3m composite intervals. All samples at ALS Kalgoorlie were sorted, dried, split via a riffle splitter using the standard splitting procedure laboratory Method Code SPL-21, pulverised in a ring mill using a standard low chrome steel ring set to >85% passing 75 micron. If sample was >3 kg it was split prior to pulverising and the |

| Criteria | JORC Code explanation | Commentary |
|--|---|--|
| and sample preparation | split, etc and whether sampled wet or dry. For all sample types, the nature, quality and appropriateness of the sample preparation technique. Quality control procedures adopted for all subsampling stages to maximise representivity of samples. Measures taken to ensure that the sampling is representative of the in situ material collected, including for instance results for field duplicate/second-half sampling. Whether sample sizes are appropriate to the grain size of the material being sampled. | remainder retained or discarded. A 250g representative split sample was taken, the remaining residue sample stored and a 50gm sample charge was taken for analysis. All samples at Ultra Trace Pty Ltd were sorted, dried, a 2.5 – 3kg sample was pulverized using a vibrating disc, was split into a 200-300g subsample and the residue sample stored. A 40gm charge taken for analysis. Composite samples returning anomalous values were sampled at 1m intervals using a scoop. For both RC and RAB drilling a duplicate sample was collected at every 25th sample, and a standard sample was collected at on nor blade refusal. RAB and RC 4m composites were taken using a sample spear. Samples were dried, crushed, split, pulverised and a 50gm charge taken. Composite samples returning anomalous gold values were sampled at 1m intervals using a sample spear. Barra Resources Pty Ltd; Auger soil was collected for though a cyclone into a large green plastic bag and lined up in rows near the hole in rows of 20. The entiret of each hole was sampled. Each hole was initially sampled by 4m composites using a spear or scoop. Once each hole was logged, intervals considered to be geologically significant were re-sampled at 1m intervals. To obtain a representative sample, the entire 1m sample was split using a riffle splitter into a calico bag. Whole diamond core samples for ore zones were sampled. Samples greater than 2.5% passing 75 microns. A 50gm pulp was taken for assaying in appropriately numbered satches, were re-sampled at 1m intervals. In addition, any highly anomalous 1m samples were dired, crushed, split, pulverised an a charge tresult, serve re-sampled at 1m intervals. The addition, any highly anomalous 1m samples were dired, crushed, split, pulverised and a charge taken for analysis. Carpentaria Exploration Company Pty Ltd; Samples were collected over 1m intervals. 2m and 4m composite samples was collected using a sample spear. About 2kg samples were collected for analysis. Samples were dried, crushed, split, p |
| Quality of assay data and laboratory tests | The nature, quality and appropriateness of the assaying and laboratory procedures used and whether the technique is considered partial or total. For geophysical tools, spectrometers, handheld XRF instruments, etc, the parameters used in determining the analysis including instrument make and model, reading times, calibrations factors | Monarch Gold Mining Company Ltd; RC samples were sent to ALS Kalgoorlie to be analysed gold by fire assay (lab code Au-AA26). This was completed using a 50grm sample charge that was fused with a lead concentrate using the laboratory digestion method FA-Fusion and digested and analysed by Atomic Absorption Spectroscopy against matrix matched standard. DC samples were also sent to Ultra Trace Pty Ltd, Canning Vale Western Australia for gold analysis by lead collection fire assay. Samples were also analysed for palladium and platinum. The Quality control at ALS involved 84 pot fire assay system. The number and position of quality control blanks, laboratory standards and repeats were determined by the batch size. Three repeat samples were generally at position 10, 30, 50 of a batch and the control blanks (one blank) at the start of a batch of 84 samples. The laboratory standards were inserted randomly and |

| Criteria | JORC Code explanation | Commentary |
|----------|--|---|
| | applied and their derivation, etc. • Nature of quality control procedures adopted (eg standards, blanks, duplicates, external laboratory checks) and whether acceptable levels of accuracy (ie lack of bias) and precision have been established. | usually two certified internal standards were analysed with a batch, but it was at the discretion of the 'run builder' as to how many standards to add to the batch and where to place them in the run. OAQC at Ultra Trace Pty Ltd was undertaken for every 27th sample. At random, two repeat samples were shoes no el babratory standard was inserted and one check sample was taken. The check sample was chosen if the first pass of fire assay shows anomalous value. Riiverina Resources Pty Ltd, Auger soil samples were solt to Ultra Trace in Perth to be analysed for gold and arsenic using an aqua regia digest and determination by ICPMS. R. Casmples were salos sent Kalgoorile Assay Laboratory for gold analysis by 50gm fire assay. Samples from holes GNRC012 to GNRC020 were also sent Kalgoorile Assay Laboratory for gold analysis by 50gm fire assay. Martin Zone samples were lass assay digest with fine AAS finish. Some samples were also sent to Ultra Trace in Perth for analysis. J 20 dord hole RAB samples from the Forehand Prospect were sent to AuxSpec International in Sydney for HyChips spectral analysis developed by AuxSpec International and CSIRO capable of analyzing dry samples stored in Chip trays at a rate of at least 1,600 per day. This was undertaken to identify alteration minerals, weathered clays, Fe oxides, and weathering intensity as well as sample mineralogy including mineral crystallinity and mineral corposition. (Results are in appendix 4 of Riverina Project Combined ATR 2006,pdf). Down Hole Electro-Magnetic (DHEM) surveys were conducted in RC drill holes GNRC001, GNRC003 and GNRC004 and three diamond drill holes. These surveys were conducted to plas ample since say. Baboratories or Australian Laboratories or Prote to analysed for gold and arsenic. Gold was determined by Aqua Regia with ICP-Mass Spectrometry to a detection limit of 0.2pp. All RC pulp samples were sent to Kalgoorie assay Laboratories or Australian Laboratories in Pertice. SayLaboratories or Australian Laboratory Services Pty Ltd |

| Criteria | JORC Code explanation | Commentary |
|---|---|--|
| | | OBM - Samples sent to accredited labrotory. The samples have been analysed by firing a 50gm portion of the sample. This is the classical fire assay process and will give total separation of gold. An ICPOES finish is used. Commercially prepared standard samples and blanks are inserted in the sample stream at a rate of 1:10. Sizing results (percentage of pulverised sample passing a 75µm mesh) are undertaken on approximately 1 in 40 samples. The accuracy (standards) and precision (repeats) of assaying are acceptable. Fire assay is considered a total technique, Aqua Regia is considered partial. |
| Verification of sampling and assaying | The verification of significant intersections by either independent or alternative company personnel. The use of twinned holes. Documentation of primary data, data entry procedures, data verification, data storage (physical and electronic) protocols. Discuss any adjustment to assay data. | Holes are not deliberately twinned. OBM - Geological and sample data logged directly into a field computer at the core yard or drill rig using Field Marshall or Geobank Mobile. Data is transferred to Perth via email and imported into Geobank SQL database by the database administrator (DBA). Assay files are received in .csv format and loaded directly into the database by the DBA. Hardcopy and/or digital copies of data are kept for reference if necessary. Monarch Gold Mining Company Ltd; Geological and sample data was logged digitally and .csv or .xls files imported into Datashed SQL database with in-built validation. Samples bags were put into numbered plastic bags and then cable tied. Samples collected daily from site by laboratory. |
| | | Data entry, verification and storage protocols for remaining operators is unknown. No adjustments have been made to assay data. |
| Location of data points | Accuracy and quality of surveys used to locate drill holes (collar and down-hole surveys), trenches, mine workings and other locations used in Mineral Resource estimation. Specification of the grid system used. Quality and adequacy of topographic control. | Monarch Gold Mining Company Ltd; The collar co-ordinates of aircore and RAB holes and RC holes RMRC001 to RMRC085 were surveyed using GPS. The co-ordinates of holes RMRC086 to RMRC177 were surveyed using the RTKGPS. All surveying was undertaken by staff of Monarch Gold Mining Company Ltd. Down hole surveys were undertaken every 5m by Ausmine using electronic multi-shot (EMS). The gird system used is GDA94 MGA Zone 51. Riverina Resources Pty Ltd; Collar co-ordinates were surveyed using a DGPS. Collar azimuth and inclination were recorded. Downhole surveys for most GNRC holes was by single shot and on rare occasions by gyro. Diamond holes surveyed by electronic multishot. The gird system used is AGD 1984 AMG Zone 51. Barra Resources Ltd; Collar co-ordinates for northings, eastings and elevation have been recorded. Collar azimuth and inclination were recorded. Drill hole collar data was collected by the First Hit mine surveyor and down hole data was collected by the drilling company and passed onto the supervising geologist. The gird system used is AGD84 Zone 51. Carpentaria Exploration Company Pty Ltd; A local Riverina South grid was employed to record collar coordinates. Holes were not downhole surveyed. Local co-ordinates were transferred to the AMG and MGA grids using a 2-point transformation. Malanti Pty Ltd; Collar locations of re-sampled RAB holes were noted using a GPS. Holes were transferred to the AMG and MGA grids using a 2-point transformation. Riverina Gold Mines NL; Collar co-ordinates for northings and eastings and have been recorded. Collar inclination was recorded. The grid used was the Riverina grid which is oriented to true north. The origin for this grid is 10,000N, 10,000E located at the south west corner of surveyed M30/98. Riverina Gold NL; For diamond holes, down hole surveys were either assumed or taken using an Eastman camera or gyro. Diamond hole locations surveyed on Riverina local grid. RC and RA |
| | | OBM (RC, DD) MGA95, zone 51. Drill hole collar positions are picked up using a Trimble DGPS subsequent to drilling. Drill-hole, downhole surveys are recorded every 30m using a reflex digital downhole camera. Some RC holes not surveyed if holes short and/or |

| Criteria | JORC Code explanation | Commentary |
|---|--|---|
| Data spacing and distribution | Data spacing for reporting of Exploration Results. Whether the data spacing and distribution is sufficient to establish the degree of geological and grade continuity appropriate for the Mineral Resource and Ore Reserve estimation procedure(s) and classifications applied. Whether sample compositing has been applied. | drilling an early stage exploration project. Exploration results are reported for single holes only. Drill hole spacing is adequate for the current resources reported externally. (Examples are discussed below) Monarch Gold Mining Company Ltd; RAB holes were drilled on 200m x 40m grids and RC holes were drilled on a 20m x 20m and 40m x 20m grids. Riverina Resources Pty Ltd; Auger soil sampling program was taken over 50m x 50m, 50m x 100m and 50m x 200m spaced grids, Silver Tongue RAB and RC holes were drilled on 25m x 25m, 25m x 50m and 50mx 50m space d grids and Corporate James RAB holes were drilled on 50m x 100m and 25m x 100m spaced grids. Barra Resources Ltd; Auger soil sampling program was taken over 50m x 50m, 50m x 100m and 50m x 200m spaced grids, Silver Tongue RAB and RC holes were drilled on 25m x 25m, 25m x 50m and 50m x 50m, 50m x 100m and 50m x 200m spaced grids, Silver Tongue RAB and RC holes were drilled on 25m x 25m, 25m x 50m and 50m x 50m, 50m x 100m and 50m x 200m spaced grids, Silver Tongue RAB and RC holes were drilled on 25m x 25m, 25m x 50m and 50m x 50m, 50m x 100m and 50m x 200m spaced grids, Silver Tongue RAB and RC holes were drilled on 25m x 25m, 25m x 50m and 50m x 50m, 50m x 100m and 50m x 200m spaced grids, Silver Tongue RAB and RC holes were drilled on 25m x 25m, 25m x 50m and 50m x 50m, 50m x 100m spaced grids, Silver Tongue RAB and RC holes were drilled on 10m x 10m, 20m x 20m and 40m x 50m spaced grids. Drill intercepts are length weighted, 1g/t lower cut-off, not top-cut, maximum 2m internal dilution. OBM drilling was generally infill in nature, closing up drill spacing to a nominal 20m x20m spacing Samples are not composited for exploration reporting. They are composited for resource estimation. |
| Orientation of data in relation to geological structure | Whether the orientation of sampling achieves unbiased sampling of possible structures and the extent to which this is known, considering the deposit type. If the relationship between the drilling orientation and the orientation of key mineralised structures is considered to have introduced a sampling bias, this should be assessed and reported if material. | Drilling was oriented at 90° to the strike of mineralisation and inclined at 60°. Examples are discussed below. Monarch Gold Mining Company Ltd; Holes were inclined at 60° and oriented towards the west or east. Riverina Resources Pty Ltd; Holes were inclined at 60° and oriented towards either the west or east. Barra Resources Ltd; Holes were either vertical or inclined at 60° and oriented towards either the west. Carpentaria Exploration Company Pty Ltd; Holes were inclined at 60° and oriented towards either the west or east. Malanti Pty Ltd; Holes were inclined at 60° and oriented towards either the west or east. Malanti Pty Ltd; Holes were inclined at 60° and oriented towards either the west or east. Riverina Gold Mines NL; Vacuum holes from RVV1 to RVV69 and from RVV126 to RVV204 were drilled vertically. Vacuum holes from RVV70 to RVV125 were inclined at 60° and oriented either east or west. Riverina Gold NL; RC holes were inclined at 60° and oriented either east or west. OBM – Drilling predominately inclined at 60 degrees towards the west. Where drilled east the holes were not ideally oriented for the steep east dipping mineralisation. It is unlikely this orientation will have introduced a sampling bias |
| Sample security | • The measures taken to ensure sample security. | Unknown for all drilling except for the following; Barra Resources Ltd. Samples received at the laboratory were logged in ALS Chemex's unique sample tracking system. A barcode was attached to the original sample bag. The label was then scanned and the weight of sample recorded together with information such as date, time, equipment used and operator name. Monarch; Sample calicos were put into numbered plastic bags and cable tied. Any samples that going to SGS were collected daily by the lab. Samples sent to ALS were placed into sample crates and sent via courier on a weekly basis. OBM - Samples were bagged, tied and in a secure yard. Once submitted to the laboratories they are stored in cages within a secure fenced compound. Samples are tracked through the laboratory via their LIMS. |
| Audits or reviews | The results of any audits or reviews of sampling techniques and data. | OBM has reviewed historic digital data and compared it to hardcopy and digital (Wamex) records. No audits of field sampling procedures has taken place. |

Section 2 Reporting of Exploration Results

(Criteria listed in the preceding section also apply to this section.)

| Criteria | JORC Code explanation | Commentary | | | | |
|---|---|---|--|--|--|--|
| Mineral tenement and land tenure status | Type, reference name/number, location and ownership including agreements or material issues with third parties such as joint ventures, partnerships, overriding royalties, native title interests, historical sites, wilderness or national park and environmental settings. The security of the tenure held at the time of reporting along with any known impediments to obtaining a licence to operate in the area. | All tenure pertaining to this report is listed below TENEMENT HOLDER AGREEMENTS M30/256 CARNEGIE GOLD PTY LTD. Carnegie Gold PTY LTD is a wholly owned subsidiary of OBM. There are no known heritage or native title issues. There are no known impediments to obtaining a licence to operate in the area. | | | | |
| Exploration done by other parties | • Acknowledgment and appraisal of exploration by other parties. | • Drilling, sampling and assay procedures and methods as stated in the database and confirmed from Wamex reports and hard copy records are considered acceptable and to industry standards of the time. The majority of resource drilling at the deposit, completed by Monarch gold was well executed and documented. | | | | |
| Geology | Deposit type, geological setting and style of mineralisation. | The geology of the Riverina area consists of a sequence of meta-basalts with minor meta-sediments and meta-ultramafics that have a northerly strike and sub-vertical to steep east dip. The area has been affected by upper greenschist to lower amphibolite grade metamorphism with many minerals exhibiting strong preferred orientations. All rock units are foliated with shear zones common. The most intense shear zones have been locally referred to as mylonite zones. Contemporaneous strike faults and late stage faults have dislocated these mylonite zones. Intense mineralisation and alteration at the Riverina underground mine is confined to the mylonite zones and strike fault systems. Gold mineralisation is intimately associated with quartz veining and sulphides within a broader mylonite zone that also contains non-mineralised parallel quartz veins. Elsewhere mineralisation is found in favourable host rocks where intersected by N-S trending strike faults. Favourable hosts include meta sediments, mafics and mafic/ultramafic contacts | | | | |
| Drill hole Information | A summary of all information material to the understanding of the exploration results including a tabulation of the following information for all Material drill holes: easting and northing of the drill hole collar elevation or RL (Reduced Level – elevation above sea level in metres) of the drill hole collar dip and azimuth of the hole down hole length and interception depth hole length. If the exclusion of this information is justified on the basis that the information is not Material and this exclusion does not detract from the understanding of the report, the Competent Person should clearly explain why | This information is excluded as this report pertains to a mineral resource estimation and individual drill results are not reported. | | | | |

| Criteria | JORC Code explanation | Commentary |
|--|---|--|
| | this is the case. | |
| Data aggregation methods | In reporting Exploration Results, weighting averaging techniques, maximum and/or minimum grade truncations (eg cutting of high grades) and cut-off grades are usually Material and should be stated. Where aggregate intercepts incorporate short lengths of high grade results and longer lengths of low grade results, the procedure used for such aggregation should be stated and some typical examples of such aggregations should be shown in detail. The assumptions used for any reporting of metal equivalent values should be clearly stated. | Original assays are length weighted. Grades are not top cut. Lower cut off is nominally 1g/t. Maximum 2m internal dilution Metal equivalents not reported. |
| Relationship between mineralisation widths and intercept lengths | These relationships are particularly important in the reporting of Exploration Results. If the geometry of the mineralisation with respect to the drill hole angle is known, its nature should be reported. If it is not known and only the down hole lengths are reported, there should be a clear statement to this effect (eg 'down hole length, true width not known'). | Intercept widths are down hole lengths. True widths are not reported given the varying orientation of drilling and mineralisation at the deposit. The geometry of the mineralisation at Riverina Mine is approx. N-S and sub vertical to steep east dippig. Drilling is oriented either east or west, perpendicular the strike of the mineralisation. |
| Diagrams | Appropriate maps and sections (with scales) and tabulations of intercepts should be included for any significant discovery being reported These should include, but not be limited to a plan view of drill hole collar locations and appropriate sectional views. | See Plans and sections |
| Balanced reporting | Where comprehensive reporting of all Exploration Results is not practicable, representative reporting of both low and high grades and/or widths should be practiced to avoid misleading reporting of Exploration Results. | If reported the location of drill hole intersections is shown on the plans and 3D diagrams and are coloured according to grade to provide context for the highlighted intercepts |
| Other substantive exploration data | Other exploration data, if meaningful and material, should be reported including (but not limited to): geological observations; geophysical survey results; geochemical survey results; bulk samples – size and method of treatment; metallurgical test results; bulk density, groundwater, geotechnical and rock characteristics; potential deleterious or contaminating substances. | There is a current DMP approval for mining at Riverina. This was applied for and granted to previous operator, Monarch Gold. There are no known metallurgical issues for Riverina ores. |

| Criteria | JORC Code explanation | Commentary |
|--------------|---|--|
| Further work | The nature and scale of planned further work (eg tests for lateral extensions or depth extensions or large-scale step-out drilling). Diagrams clearly highlighting the areas of possible extensions, including the main geological interpretations and future drilling areas, provided this information is not commercially sensitive. | Infill and extensional drilling at Riverina. Metallurgical and Geotechnical drilling Mining appraisal studies Assessment of all regional data to develop new exploration targets. |

(Criteria in this section apply to all succeeding sections.)

Section 3 Estimation and Reporting of Mineral Resources

(Criteria listed in the preceding section also apply to this section.)

| Criteria | JORC Code explanation | Commentary |
|------------------------------|---|---|
| Database integrity | Measures taken to ensure that data has not been corrupted by, for example, transcription or keying errors, between its initial collection and its use for Mineral Resource estimation purposes. Data validation procedures used. | Data from EGL/OBM drilling captured into Field Marshall logging software. Data sent from site and imported into SQL database via DBMS. Validation checks in SQL database ensure data integrity is not compromised. The data is verified by company geologists before being sent to the DBA for validation or passing Geobank Software validation protocols Historic data has been verified by checking historical reports on the project. The Competent Person has undertaken a number of validation checks on the database, using Micromine siftware which include, but are not limited to, checks for overlapping intervals, checks for missing data/records, visual checks on drill hole locations and traces to identify any possible survey issues. No major issues were detected |
| Site visits | Comment on any site visits undertaken by the Competent Person and the outcome of those visits. If no site visits have been undertaken indicate why this is the case. | Numerous site visits completed to: View geology in existing open pit View drilling operations Ensure there are no impediments to development |
| Geological interpretation | Confidence in (or conversely, the uncertainty of) the geological interpretation of the mineral deposit. Nature of the data used and of any assumptions made. The effect, if any, of alternative interpretations on Mineral Resource estimation. The use of geology in guiding and controlling Mineral Resource estimation. The factors affecting continuity both of grade and geology. | Mineralised structures are roughly N-S striking, sub-vertical to steeply east dipping. The main lodes have been previously mined and are sub-vertical. Late stage E-W structures are mapped in theunderground workings and would extend east towards the central and East lodes. Minor sinistral offsets of up to 5m are noted in underground workings. These would similarly affect the central and east mineralisation but were not accounted for in the interpretation due to difficulties in defining their location with the availablr drill spacing. Structural date from OBM drillingwas used to guide the orientation of mineralised lodes where possible. Inspection of core and ore shows the mineralisation to be associated with silica sericite alteration and .quartz-carbonate veining. Resource interpretations are guided by presence and intensity of veining and/or alteration noted in logging. Geological continuity of N-S strictures are well defined, although sometimes terminate abruptly, possibly due to the minor offsets caused by the E-W structures. The main lodes at riverina are geologically continuous over 1km and limited only by drilling depth. Mineralisation is also locally stoped by intruding pegmatite dykes, the location of which are well understood. |
| Dimensions | The extent and variability of the Mineral Resource expressed as length (along strike or otherwise), plan width, and depth below surface to the upper and lower limits of the Mineral Resource. | The main lodes at riverina are geologically continuous over 1km in a N-S direction and defined to a depth of 240m below surface. The central and East lodes extend for a similar strike length but are not as depth extensive. The deposit extends for 320m in an E-W direction |

| Criteria | JORC Code explanation | Commentary |
|---|--|---|
| Estimation and modelling techniques | The nature and appropriateness of the estimation technique(s) applied and key assumptions, including treatment of extreme grade values, domaining, interpolation parameters and maximum distance of extrapolation from data points. If a computer assisted estimation method was chosen include a description of computer software and parameters used. The availability of check estimates, previous estimates and/or mine production records and whether the Mineral Resource estimate takes appropriate account of such data. The assumptions made regarding recovery of by-products. Estimation of deleterious elements or other non-grade variables of economic significance (eg sulphur for acid mine drainage characterisation). In the case of block model interpolation, the block size in relation to the average sample spacing and the search employed. Any assumptions about correlation between variables. Description of how the geological interpretation was used to control the resource estimates. Discussion of basis for using or not using grade cutting or capping. The process of validation, the checking process used, the comparison of model data to drill hole data, and use of reconciliation data if available. | Im composite samples coded to the mineralised domains used as inputs to estimation. Only RC and diamond drilling samples used for estimation. Ordinary Kriging (OK) was used to estimate gold grades into a 3-dimensional block model. Estimation parameters derived from modelled semi-variograms. Micromine software was used for the estimation. High grade cuts up to 30g/t were applied to 1m composite data based on analysis of individual domains. The parent block dimensions used were 10m NS by 2m EV by 10m vertical with sub-cells of 1m by 0.5m. Drill hole spacing is approximately 20m between section and 20m along section. A parent block size of 10m x 2m x 10m was selected (approx. 50% of data spacing) using QKNA. An orientated ellipsoid search was used to select data and was based on parameters derived from the variography. Estimation completed in 3 runs each with less restrictive search, and minimum sample parameters. The initial interpolation pass was used with a maximum range less than the range of the principal direction of the modelled variogrms. Maximum number of samples required reduced for each subsequent run. A fourth run was employed to fill unestimated blocks with the value of the nearest sample. No estimation of deleterious elements was carried out. Only Au was interpolated into the block model. Previous resource estimates have been completed in 2007 No assumptions have been made regarding recovery of by-products. Selective mining units were not modelled in the Mineral Resource Only Au was estimated so correlation analysis was to possible The deposit mineralisation was constrained by wireframes constructed using a 0.5 g/t Au cut-off grade in association with logged geology, particularly the presence of quartz veining and biotite-sulphide alteration. The wireframes were applied as hard boundaries in the estimate. Grade capping was applied on |
| Moisture | Whether the tonnages are estimated on a dry basis or with natural moisture, and the method of determination of the moisture content. | • Tonnages and grades were estimated on a dry in situ basis. No moisture values were reviewed. |
| Cut-off parameters | The basis of the adopted cut-off grade(s) or quality parameters applied. | The Mineral Resource has been reported at a 0.5 g/t Au cut-off based on assumptions about economic cut-off grades for open pit mining. The portions of the Mineral Resource that exists below the pit shell was reported using a 2 g/t cut-off grade, being an approximate estimate of the incremental cut-off for narrow vein underground open stoping. |
| Mining factors or assumptions | Assumptions made regarding possible mining methods, minimum mining dimensions and internal (or, if applicable, external) mining dilution. It is always necessary as part of the process of determining reasonable prospects for eventual economic extraction to consider potential mining methods, but the assumptions | It is intended to adopt a selective open cut mining practise at the deposit. The Riverina Mineral Resource update was reported by applying the conceptual \$2,400 pit shell which was generated using the Mineral Resource block model. A possible economic mining inventory was determined from the Measured, Indicated and Inferred material within the unconstrained Mineral Resource. Pit slopes used in the conceptual optimisation were based on typical slope parameters used in the Western Australian goldfields for oxide, transition and fresh respectively. Allowance was made for in-pit ramps. Assumed mining costs were applied on a progressive bench by bench basis using contractor supplied budget quotations for the Davyhurst project received in October 2018 for the Davyhurst project area. The average mining costs for the pit shell was estimated to be \$4.2 per tonne of material |

| Criteria | JORC Code explanation | Commentary |
|--|--|---|
| | made regarding mining methods and parameters when estimating Mineral Resources may not always be rigorous. Where this is the case, this should be reported with an explanation of the basis of the mining assumptions made. | mined. The conceptual combined processing and administration cost applied was \$43 per tonne processed. A dilution factor of 15% and mining recovery of 95% was applied to define the potential economic mining inventory within the pit shell. The Main Lodes (previously mined by underground methods) are thought to be amenable to underground mining, being of sufficient grade and continuity. With the exception of the underground cut-off as mentioned above, no modifying factors were applied to the underground portion of the Mineral Resource. |
| Metallurgical factors or assumptions | • The basis for assumptions or predictions regarding metallurgical amenability. It is always necessary as part of the process of determining reasonable prospects for eventual economic extraction to consider potential metallurgical methods, but the assumptions regarding metallurgical treatment processes and parameters made when reporting Mineral Resources may not always be rigorous. Where this is the case, this should be reported with an explanation of the basis of the metallurgical assumptions made. | Riverina has no known reported metallurgical issues. Metallurgical test-work will be completed as part of the part of the mining studies due for completion in 2020 Results from previous processing have demonstrated that good gold recovery can be expected from conventional CIL processing methods. |
| Environmental factors or assumptions | Assumptions made regarding possible waste and process residue disposal options. It is always necessary as part of the process of determining reasonable prospects for eventual economic extraction to consider the potential environmental impacts of the mining and processing operation. While at this stage the determination of potential environmental impacts, particularly for a greenfields project, may not always be well advanced, the status of early consideration of these potential environmental impacts should be reported. Where these aspects have not been considered this should be reported with an explanation of the environmental assumptions made. | The area is not located in an environmentally sensitive area so there is no reason to believe that environmental approvals would restrict development of the project. |
| Bulk density | Whether assumed or determined. If assumed, the basis for the assumptions. If determined, the method used, whether wet or dry, the frequency of the measurements, the nature, size and representativeness of the samples. The bulk density for bulk material must have been measured by methods that adequately account for void spaces (vugs, porosity, etc), moisture and differences between rock and alteration zones within the deposit. Discuss assumptions for bulk density estimates used in the evaluation process of the different materials. | Bulk density determinations were derived from measurements (immersion method) made on recent core samples drilled by OBM. Historic bulk densities for fresh basalt collected from underground in 1988 were analysed. The mean fresh rock density from recent drilling compared closely with the mean density of underground samples. Bulk density values used in the resource were 2.1t/m3, 2.5t/m3 and 2.88t/m3 for oxide, transitional and fresh mineralisation respectively. It is assumed there are minimal void spaces in the rocks within the Riverina deposit. Values applied in the Riverina block model are similar to other known bulk densities from similar geological terrains. |

| Criteria | JORC Code explanation | Commentary |
|---|---|--|
| Classification | The basis for the classification of the Mineral Resources into varying confidence categories. Whether appropriate account has been taken of all relevant factors (ie relative confidence in tonnage/grade estimations, reliability of input data, confidence in continuity of geology and metal values, quality, quantity and distribution of the data). Whether the result appropriately reflects the Competent Person's view of the deposit. | Mineral Resources were classified in accordance with the Australasian Code for the Reporting of Exploration Results, Mineral Resources and Ore Reserves (JORC, 2012). The classification takes account of confidence in the geological interpretation, sample density and assay QAQC. In order to avoid a mosaic style of classification, solid wireframes were constructed to encompass areas considered to adequately fulfil the requirement to be classified as either, measured, indicated or inferred: Measured – Near surface areas defined by close spaced RC grade control drilling Indicated – Areas with drill spacing up to approximately 20ME x 20mN and with reasonable confidence in the geological interpretation and grade continuity Inferred – Areas with drill spacing in excess of 20mE x 20mN and where grade continuity is poorer as defined by a lower sample density, even though geological continuity may be apparent. The input data is comprehensive and of sufficient quality for use in the MRE. Significant recent drilling, covering the entire deposit, has confirmed the location and tenor of many historic drill-holes. Assay QAQC is of sufficient quality for the assays to be used in the MRE. There is sufficient understanding of the geology to support the current interpretation in terms of continuity. The Mineral Resource estimate appropriately reflects the view of the Competent Person. |
| Audits or reviews | The results of any audits or reviews of Mineral Resource estimates. | • The MRE has not been audited or reviewed in detail. However, personnel from CSA Global made two visits with the competent person to discuss lode interpretation options and estimaton parameters while the MRE was in progress. |
| Discussion of relative accuracy/ confidence | Where appropriate a statement of the relative accuracy and confidence level in the Mineral Resource estimate using an approach or procedure deemed appropriate by the Competent Person. For example, the application of statistical or geostatistical procedures to quantify the relative accuracy of the resource within stated confidence limits, or, if such an approach is not deemed appropriate, a qualitative discussion of the factors that could affect the relative accuracy and confidence of the estimate. The statement should specify whether it relates to global or local estimates, and, if local, state the relevant tonnages, which should be relevant to technical and economic evaluation. Documentation should include assumptions made and the procedures used. These statements of relative accuracy and confidence of the estimate of the estimate should be compared with production data, where available. | The Riverina Mineral Resource estimate is considered to be reported with a reasonable degree of confidence. The data quality is good and the drill holes from recent drilling have detailed logs produced by qualified geologists. Historic logging has been reviewed. The Mineral Resource statement relates to global estimates of tonnes and grade. Confidence in the estimate allows reasonable quantification of global metal content. However at a local scale there are risks associated with the estimation. The interpretation is considered globally robust but at a local scale variations to ore geometry could be expected. The deposit is not currently being mined. Although previously mined, production data for Riverina is not available for review. |